2021 NMSU ACES Beef, Dairy and Livestock Update

Presented by the NMSU Cooperative Extension Service



BE BOLD. Shape the Future. **College of Agricultural, Consumer and Environmental Sciences** Cooperative Extension Service

2021 NMSU ACES BEEF, DAIRY AND LIVESTOCK UPDATE

Presented by NMSU Cooperative Extension Service

Organizing Committee and Editorial Board

Chair: Craig Gifford, Extension Beef Cattle Specialist, Extension Animal Sciences and Natural Resources

Nancy Flores, Food Technology Specialist, Extension Family & Consumer Sciences

Marcy Ward, Extension Livestock Specialist, Extension Animal Sciences and Natural Resources

Casey Spackman, Extension Range Management Specialist, Extension Animal Sciences and Natural Resources

Leonard Lauriault, Certified Forage and Grassland Professional

College Professor - Superintendent and Forage Crop Management Scientist

Lena Sanchez, Graduate Student, Agriculture and Extension Education



TABLE OF CONTENTS

FACILITATING KNOWLEDGE EXCHANGE AROUND STRATEGIES FOR SUSTAINABILITY3
RURAL VETERINARY SHORTAGE IN NEW MEXICO7
EVALUATION OF THE IMPACTS OF INCONSISTENT CONSUMPTION OF INSECT GROWTH REGULATOR ON FILTH FLY POPULATION CONTROL IN A SIMULATED FIELD
ENVIRONMENT9
MOBILE SLAUGHTER UNITS POTENTIAL WITHIN NEW MEXICO14
DEVELOPMENT OF A LARGE ANIMAL MASS MORTALITY PLAN18
USING FILTER PAPER AND GLASS VIAL BIOASSAYS TO DETERMINE CHEMICAL RESISTANCE OF PERMETHRIN RESISTANT AND SUSEPTIBLE HORN FLY (DIPTERA: MUSCIDAE) POPULATIONS
NEW MEXICO LIVESTOCK PRODUCERS' INTEREST IN A STATE MEAT INSPECTION PROGRAM AND DIRECT MARKETING TO CONSUMERS
SEASONAL YIELD AND ANIMAL PREFERENCE FOR IRRIGATED WINTER CEREAL FORAGES
UNDER CONTINUOUS STOCKING IN A SEMIARID; SUBTROPICAL REGION
PURPOSE OF THE NEW MEXICO YOUTH BEEF FEEDER CONTEST IN YOUTH DEVELOPMENT30
PERMITS REQUIRED FOR MOBILE SLAUGHTER
TAKING CARE OF COWS BY TAKING CARE OF PEOPLE, UNDERSTANDING THE DAIRY LABOR CONUNDRUM
EFFECTS OF ANTIBIOTIC CLASS, TREATMENT FREQUENCY AND METAPHYLAXIS MANAGEMENT
ON PERFORMANCE IN YEARLING BULLS42
NEW MEXICO CALF MANAGEMENT AND MARKETING SURVEY44
COMPLEMENT SYSTEM ACTIVITY IN FEEDLOT HEIFER CALVES AFFECTED BY BRD48
TESTING OF A LORA-WAN DIGITAL RANCHING ON DESERT RANGELANDS: SOME PRACTICAL

Testing of a LoRa-WAN digital ranching system on desert rangelands: some practical experiences

Matthew McIntosh^{*}, Andres Cibils^{*}, Shelemia Nyamuryekung'e^{*}, Richard Estell[†], Andrew Cox^{*}, Danielle Duni^{*}, Santiago Utsumi^{*}, Qixu Gong[‡], Anthony Waterhouse[₱], John Holland[₱], Huiping Cao[‡], Laura Boucheron^Ω, Huiying Chen[‡], Sheri Spiegal[†]

^{*}Department of Animal and Range Sciences, New Mexico State University, Las Cruces, NM, 88003; [†]United States Department of Agriculture-Agriculture Research Service, Jornada Experimental Range, Las Cruces, NM, 88003, USA; [‡]Department of Computer Science, New Mexico State University, Las Cruces, NM, 88003, USA; [®]SRUC, Future Farming Systems, West Mains Road, Edinburgh, EH9 3JG Scotland, UK; ^ΩKlipsch School of Electrical & Computer Engineering, New Mexico State University, Las Cruces, NM 88003 **Key words:** precision livestock farming, precision grazing, digital agriculture, beef cattle, GPS-tracking, rain gauge sensor, water level sensor

Introduction

Precision livestock farming (PLF) is an agricultural strategy emerging that incorporates sensors and data analytics inform management decisions to (Neethirajan, 2017; Tedeschi et al., 2021). Though common in household and more intensive livestock and crop production systems, Internet of Things (IoT) tools are in earliest stages of development for extensive beef and sheep production systems on arid rangeland primarily due to limited infrastructure and lack of Wi-Fi, cellular (e.g. 3 and 4G), or satellite network access. Yet Long Range Wide Area Networks (Lora-WAN) could offer a high efficiency and low-cost solution to this hindrance as they promise near-real time long-range coverage (e.g. > 6 mi), a strong signal, long battery life, and customizable data collection units (e.g. widgets or sensors), compared to other conventional network types (Bocquier et Precision al., 2014). livestock technologies could provide New Mexican livestock producers novel tools for realtime monitoring of animal location and activity, asset tracking, and infrastructure monitoring in the face of a dwindling workforce and harsher climate (Spiegal et al., 2020).

This study aimed to test a PLF LoRa-WAN-based monitoring system across four pastures (12,000 ac) of Chihuahuan Desert rangeland. We report the installation protocol, maintenance, and practical applications associated with the system.

Materials and Methods

This PLF system consisted of a single Kerlink® LoRa-WAN iStation gateway, a remote 100-watt solar panel system (consisting of Renogy® components), a pair of Ubiquity® NanoBeam M2 airMAX Bridge Wi-Fi backhaul extenders, 43 LoRa WAN-enabled Abeeway® Industrial trackers, one Decentlab® tipping bucket rain gauge, and one Decentlab® water level sensor.

In this system, small packets of data can be transmitted from sensors to the LoRa WAN gateway on to the network server via one or more of a variety of backhaul systems including Wi-Fi, Ethernet, and 3G or 4G cellular GSM. The system we tested utilized a Wi-Fi backhaul, though it had GSM backhaul capability as well. Data transmission from the network server to the cloud or application endpoint was achieved via a secure payload transmission control protocol and coupled internet protocol (TCP/IP) or secure sockets layer (SSL; Figure 1). Flow of data was bidirectional such that sensor configuration could be modified using the applications server (a user-friendly internet dashboard) and transmitted via the cloud and network server back to the sensors to configure data acquisition frequency and precision.

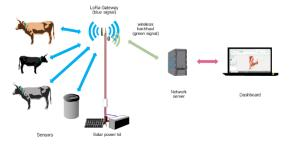


Figure 1. Dataflow between LoRa-enabled sensors, network gateway and antenna (tower with solar power kit), network server, and dashboard. Collars on COWS represent LoRaWAN-enabled industrial tracking sensors used to monitor animal location in close-to-real time. Gray bucket represents a LoRaWANenabled tipping bucket rain gauge. The network server was a desktop computer connected to the internet via broadband. Cloud computing was used for data storage. The solar panel kit powered the gateway and Wi-Fi backhaul that transmitted LoRa data packets to and from the hard-wired internet connection at the ranch house. The applications dashboard is shown on a laptop computer with red points illustrating near real time cow location. Blue bi-directional arrows represent LoRa WAN signal, whereas a green bidirectional line represents Wi-Fi backhaul and a pink bi-directional line represents the TCP/IP SSL secure transmission of sensor payloads.

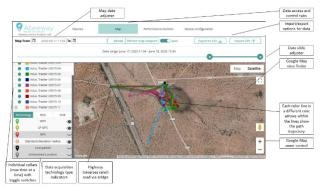
Industrial trackers equipped with global positioning system (GPS) were placed on custom collars on 43 rangeland beef cows and geo-positioning data was collected at 15-minute intervals for approximately 3 months from March 9 – June 9, 2020. The user dashboard was equipped for remote visualization of animal location, and offered several additional geo-positioning settings (e.g. time difference of arrival, Wi-Fi sniffing, and low power GPS) aimed at conserving battery life. The tipping bucket rain gauge and water level sensor settings were edited and visualized on a separate Decentlab® dashboard. All animal handling protocols were approved by the New Mexico State University IACUC.

Results and Discussion

The 100 watt solar and battery power system appeared adequate for the LoRa-WAN gateway and Wi-Fi backhaul. though there was only intermittent inoperability of the system as a whole, which may have been related to power, Wi-Fi backhaul, or other untraceable issues (e.g. weather and plant interference). The battery power of the industrial trackers was less than expected and dropped from 100 to \sim 35% over the three-month trial. The GPS data packets were recovered at 0 – 1.3 hour intervals and 46 ± 4% of GPS data packets were received on average, though for some weeks and pastures this data acquisition exceed 80% of expected GPS fixes. Power and Wi-Fi backhaul issues may have played a role in acquisition rates, in addition to upload channel and signal spreading factor settings, which were set to transmit over only one of six available channels. Battery life and data collection rates of precipitation events and trough water level were more consistent and reliable across the testing period (albeit these also timed out when the Wi-Fi system went down).

The system cost per cow is projected to range from ~\$50 – 90 dollars per year depending on the level of features added. This system required new equipment and associated infrastructure, including cow trackers and other sensors, custom collars, Wi-Fi backhauling system, solar power and battery kit, and an annual subscription for licenses and use of dashboards. Current tests are being conducted to determine the reliability of utilizing 3 or 4G cellular backhaul as an additional data communication system, though this could add an additional data plan cost component.

Figure 2. Example of Abeeway® Device Analyzer dashboard and map viewfinder 'tab'.



Overall, the system, in its current provided several unique state, management tools. The rancher using the system quickly became accustomed to checking the online dashboard in the morning before heading out to visually inspect the animals. This resulted in less time invested in finding and tracking of animal locations and frequently grazed areas. In some instances, the system helped identify when cows had crossed a fenced boundary and ranch employees were able to quickly find and re-pen escaped cattle that were being tracked in near-real time. The rancher also became acquainted with cattle watering-bouts by watching daily return intervals on the dashboard, which resulted in reliable predictions of times when animals would be in watering corrals and could be gathered for evaluation.

The rancher checked the water level sensor daily to ensure animals in the pasture had access to fresh water. This process alone has merit for greatly reducing personnel and fuel costs associated with water monitoring, especially in hot summer months, in addition to enhancing peace of mind (Elias et al., 2020).

Data mining and calculation of animal behavior variables like minimum area explored also dailv suggest promising application to identify and develop alerts to inform ranchers of potential problems with individuals or cohorts of cattle. Cows apparently reduced daily area explored around days of calving, so real-time monitoring of this and other variables could eventually be incorporated into this and similar systems to provide real-time signals of cow welfare to producers (Figure 3).

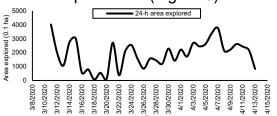


Figure 3. Example of GPS-derived behavioral metric and its relationship to parturition date. In this example, the cow gave birth on March 20, 2020 which coincided with daily area exploration nadir (0.1 ha).

Summary and New Mexico Impact

This case study revealed that mounting a real-time Lora-WAN system for PLF is possible on desert rangeland and could offer producers a user-friendly tool for close-to-real-time monitoring of animal location, activity patterns, as well as precipitation and trough water levels.

Acknowledgements

Many thanks to: Tony Spence, Marcus Krohn, Carlos Herrera, Dave Thatcher, Ernest Banegas, Caleb Doss, and Eli Mines.

References

Bocquier, F., N. Debus, A. Lurette, C. Maton, G. Viudes, M. Jouven, M. Supagro, M. Supagro, and D. Merle. 2014. Elevage de précision en systèmes d'élevage peu intensifiés. 27:101–111. Elias, B. E., S. Aney, G. Duff, C. Gifford, S. Spiegal, A. Cibils, J. Steiner, and R. Estell. 2020. Snapshot of rancher perspectives on creative cattle management options. Rangelands. 1–5. Neethirajan, S. 2017. Sensing and Bio-Sensing Research Recent advances in wearable sensors for animal health management. Sens. Bio-Sensing Res. 12:15–29.

Spiegal, S., A. F. Cibils, B. T. Bestelmeyer, J. L. Steiner, R. E. Estell, D. W. Archer, B. W. Auvermann, et al. 2020. Beef Production in the Southwestern United States: Strategies Toward Sustainability. Front. Sustain. Food Syst. 4:1–8.

Tedeschi, L. O., P. L. Greenwood, and I. Halachmi. 2021. Advancements in sensor technology and decision support intelligent tools to assist smart livestock farming. J. Anim. Sci. 99:1–11.